

State Transportation Board Meeting

June 18, 2025

1



Georgia Department of Transportation

Invocation
Pledge of Allegiance
Roll Call
Welcome Remarks
Approval of Minutes





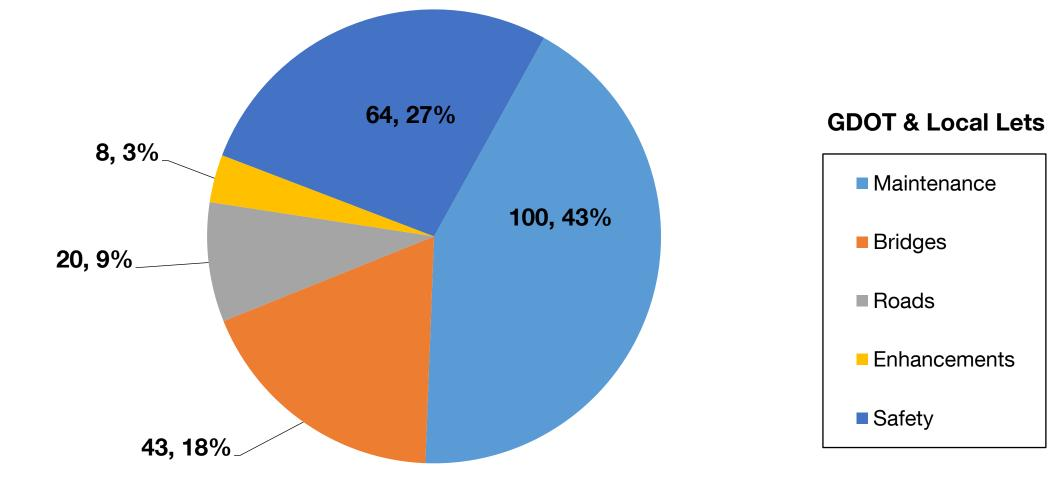
July 2025 Letting Report

Albert V. Shelby, III Director of Program Delivery June 18, 2025



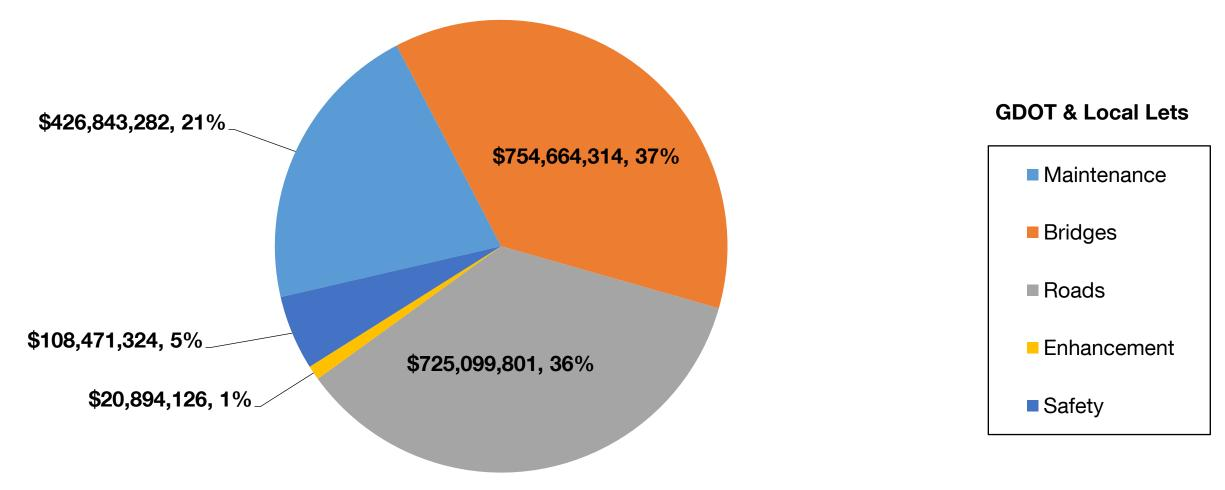


Fiscal Year 2025 Letting Report Number of Projects Let in FY 2025 (Contractor Low Bid Award Data)





Fiscal Year 2025 Letting Report Dollar Amount of Projects Let in FY 2025 (Contractor Low Bid Award Data)



As of May 30, 2025 Source Bidding Administration

Total = \$2,035,972,847



6

May 2025 Letting Results

| Summary | Presented to GDOT Board (Includes Adjustments) | Low Bid (Awarded to Contractor) | Low Bid w/Adjustments (Total Project Obligation) | | | | |
|---|--|------------------------------------|--|--|--|--|--|
| GDOT Let (Project Count) | 13 | 13 | 13 | | | | |
| GDOT Let (Dollars) | \$269,801,893 | \$242,608,463 | \$266,673,998 | | | | |
| Local Let (Project Count) | 2 | NA | NA | | | | |
| Local Let (Dollars) | \$5,050,954 | NA | NA | | | | |
| *Low Bid Award Amount includes the Deferred and Awarded projects. Does not include Engineering and Inspection, Utilities, Liquid AC, Incentives, LMIG and Rejected projects. Source Bidding Admin | | | | | | | |

GDOT and Local Let Projects

July 2025 Letting



| Project ID | Description | Primary County | Primary Work Type | Congressional District | Project Let By | Project Sponsor |
|------------|--|----------------|----------------------------|---------------------------|-------------------|-----------------|
| 0020745 | HARRIS NECK RD @ 1 LOC - OFF-SYSTEM SAFETY IMPROVEMENTS-HRRR | McIntosh | Pavement Markings | 001 | DOT | GDOT |
| M006356 | SR 23 @ALTAMAHA RVR &SR 30 @CSX #937669N- BRIDGE PRESERVATION | Chatham | Bridges | 001 | DOT | GDOT |
| M006484 | I-95 @ 7 LOCS IN CAMDEN GLYNN & MCINTOSH- BRIDGE PRESERVATION | Camden | Bridges | 001 | DOT | GDOT |
| M006630 | SR 4BU/US 1 FROM W OF WILKERSON STREET TO SR 38 | Ware | Resurface & Maintenance | 001 | DOT | GDOT |
| 0008384 | SIGNAL SYSTEM UPGRADE @ 16 LOCS - PHASE IV | Dougherty | Signals | 002 | LOC | Albany |
| 0016112 | SR 30 @ LAMAR ROAD/PECAN ROAD | Sumter | Roundabout | 002 | DOT | GDOT |
| M005074 | SR 26 FROM CHATTAHOOCHEE COUNTY LINE TO SCHLEY COUNTY LINE | Marion | Resurface & Maintenance | 002 | DOT | GDOT |
| M006432 | SR 19 FROM SR 3 TO SR 247 & SR 19EA FROM SR 19 TO SR 19 | Bibb | Resurface & Maintenance | 002 | DOT | GDOT |
| M006505 | SR 49 FROM RANDOLPH ST TO SR 90 & SR 90 FROM SR 26 TO SR 49 | Macon | Resurface & Maintenance | 002 | DOT | GDOT |
| 0017691 | CITY OF COLUMBUS RESURFACING @ 8 LOCS | Muscogee | Resurface & Maintenance | 002, 003 | LOC | GDOT |
| 311400- | I-75 FROM I-16 TO CR 478/PIERCE AVE - PHASE VI | Bibb | Widening | 002, 008 | DOT | GDOT |



| Project ID | Description | Primary County | Primary Work Type | Congressional District | Project Let By | Project Sponsor |
|------------|---|----------------|-----------------------------|--------------------------------------|-------------------|-----------------------------|
| 0016576 | CR 261/OLD CORINTH ROAD @ SANDY CREEK | Coweta | Bridges | 003 | DOT | GDOT |
| 0019518 | SR 85 @ CR 187/CENTRAL CHURCH ROAD - TIA | Harris | Intersection Improvement | 003 | DOT | Columbus/Muscogee County |
| 0015216 | CS 236/HUGH HOWELL ROAD @ SR 8 CONN | DeKalb | Operational Improvement | 004 | LOC | Tucker |
| M006124 | SR 13 FROM FULTON COUNTY LINE TO CS 757/CHAMBLEE TUCKER RD | DeKalb | Resurface & Maintenance | 004, 005 | DOT | GDOT |
| M006556 | SR 410/US 78 FROM I-285 TO SR 10 | DeKalb | Resurface & Maintenance | 004, 005 | DOT | GDOT |
| 0019559 | SHARP CURVE WARNING SIGNS @ 16 LOCS IN DISTRICT 7 | Appling | Signing | 004, 005, 006, 007, 011, 013, 014 | DOT | GDOT |
| 0019611 | SHARP CURVE HIGH FRICTION SURFACE TREATMENT @ 5 LOCS | Cobb | Sharp Curve Treatments | 004, 005, 011, 013, 014 | DOT | GDOT |
| 0019348 | SR 3 & SR 42 @ 6 LOCS IN CLAYTON & FULTON - VRU | Fulton | Pedestrian Crossings | 005 | DOT | GDOT |
| 0020954 | I-75 FROM I-20 TO I-85 | Fulton | Lighting | 005 | DOT | GDOT |
| M006291 | SR 3 CONN FROM SR 3 TO N OF CR 392/UPPER RIVERDALE ROAD | Clayton | Resurface & Maintenance | 005 | DOT | GDOT |
| M006470 | SR 154 FROM SR 70 TO I-285 | Fulton | Resurface & Maintenance | 005, 006 | DOT | GDOT |



| Project ID | Description | Primary County | Primary Work Type | Congressional District | Project Let By | Project Sponsor |
|------------|---|----------------|----------------------------|---------------------------|-------------------|-----------------|
| M006701 | I-75 FROM I-285 TO N OF HICKORY GROVE ROAD - EXPRESS LANES | Cobb | Pavement Markings | 006, 011 | DOT | GDOT |
| 0020198 | SR 2 & SR 11 @ 14 LOCS IN LUMPKIN; RABUN & TOWNS COUNTY | Lumpkin | Guardrail | 007, 009 | DOT | GDOT |
| 0015553 | SR 7/SR 127/US 41 @ BIG INDIAN CREEK IN PERRY | Houston | Bridges | 008 | DOT | GDOT |
| 0020737 | OFF-SYSTEM SAFETY IMPROVEMENTS @ 1 LOC IN DODGE COUNTY-HRRR | Dodge | Pavement Markings | 008 | DOT | GDOT |
| 422390- | SR 89/US 441 FROM ORANGE STREET TO N OF SR 122 - TIA | Clinch | Widening | 008 | DOT | GDOT |
| M006543 | SR 29 FROM N OF SR 29BU TO SR 24 | Baldwin | Resurface & Maintenance | 008 | DOT | GDOT |
| M006629 | SR 89/US 441 FROM ECHOLS COUNTY LINE TO N OF ORANGE STREET | Clinch | Resurface & Maintenance | 008 | DOT | GDOT |
| M006640 | SR 135 & SR 135 SO FROM COFFEE COUNTY LINE TO S OF SR 19 | Jeff Davis | Resurface & Maintenance | 008 | DOT | GDOT |
| M006656 | I-75 NB FROM I-475 TO SR 42 | Monroe | Pavement Markings | 008 | DOT | GDOT |
| M006694 | I-75 SB & NB @ WEIGH STATION IN LOWNDES COUNTY | Lowndes | Resurface & Maintenance | 008 | DOT | GDOT |
| M006715 | SR 26 FROM W OF JESSUP STREET/BLECKLEY TO W OF SR 19/LAURENS | Bleckley | Resurface & Maintenance | 008, 012 | DOT | GDOT |



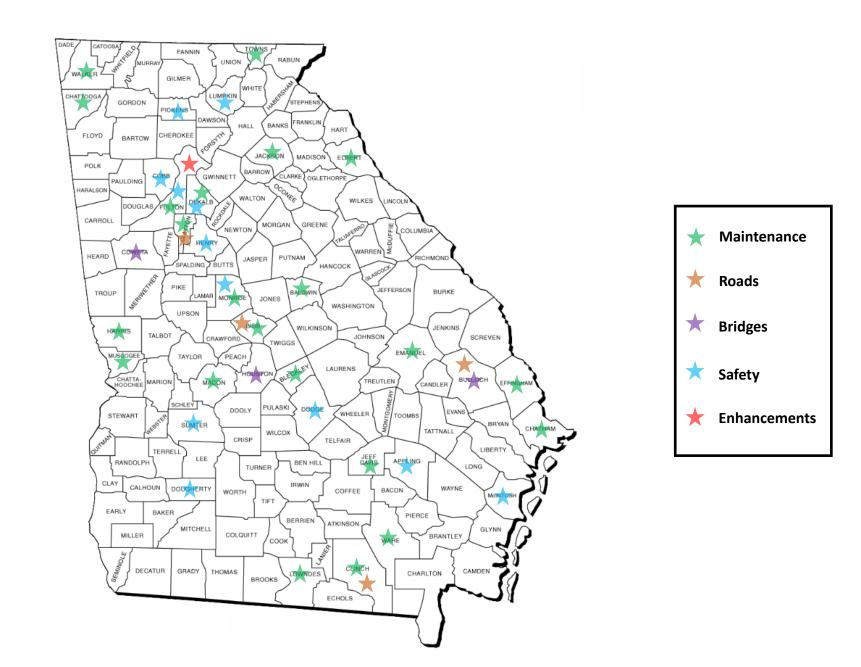
| Project ID | Description | Primary County | Primary Work Type | Congressional District | Project Let By | Project Sponsor |
|------------|---|----------------|----------------------------|---------------------------|-------------------|-----------------|
| M005750 | SR 339 FROM 0.01 MI S OF SR 66 TO 0.01 MI W OF SR 17/SR 515 | Towns | Resurface & Maintenance | 009 | DOT | GDOT |
| M006607 | SR 17 FROM WHITE COUNTY LINE TO SR 2 | Towns | Resurface & Maintenance | 009 | DOT | GDOT |
| M006538 | SR 330 FROM SR 82/BARROW TO SR 15 ALT/JACKSON | Jackson | Resurface & Maintenance | 009, 010 | DOT | GDOT |
| M006579 | SR 11; SR 15 ALT; SR 59; SR 72 & SR 138 @5 LOCS-BRIDGE REHAB | Jackson | Bridges | 009, 010 | DOT | GDOT |
| 0015916 | SR 20 @ CS 992/MCGARITY ROAD & CS 608/LAWRENCEVILLE STREET | Henry | Operational Improvement | 010 | DOT | GDOT |
| M005746 | SR 77 CONN FROM 0.02 MI E OF SR 17 TO SR 77 | Elbert | Resurface & Maintenance | 010 | DOT | GDOT |
| M006692 | SR 79 FROM LINCOLN COUNTY LINE TO SR 72 | Elbert | Resurface & Maintenance | 010 | DOT | GDOT |
| 0016116 | SR 53BU @ DRAGON DRIVE | Pickens | Roundabout | 011 | DOT | GDOT |
| 0013804 | SR 119 @ OGEECHEE RIVER & OVERFLOW 13.6 MI SE OF BROOKLET | Bulloch | Bridges | 012 | DOT | GDOT |
| 0015114 | SR 73/US 301 FROM S OF RANDY LOWERY ROAD TO S OF CLITO ROAD | Bulloch | Passing Lanes | 012 | DOT | GDOT |
| M006611 | SR 26 FROM W OF SR 4 TO W OF SR 56 | Emanuel | Resurface & Maintenance | 012 | DOT | GDOT |



| Project ID | Description | Primary County | Primary Work Type | Congressional District | Project Let By | Project Sponsor |
|------------|--|----------------|----------------------------|---------------------------|-------------------|-----------------|
| M006631 | SR 17 FROM N OF ANDERSON AVE TO SCREVEN COUNTY LINE | Effingham | Resurface & Maintenance | 012 | DOT | GDOT |
| 0016927 | SR 3/US 19 @ SR 138 SPUR | Clayton | Operational Improvement | 013 | DOT | GDOT |
| M006553 | SR 337 FROM ALABAMA STATE LINE TO OLD SR 337 | Chattooga | Resurface & Maintenance | 014 | DOT | GDOT |
| M006625 | SR 1/US 27 FROM WALKER COUNTY LINE TO N OF PARK CITY ROAD | Walker | Resurface & Maintenance | 014 | DOT | GDOT |
| 0017907 | I-16 INTERCHANGES - ITS CCTV DEPLOYMENT | Appling | ITS | ALL | DOT | GDOT |



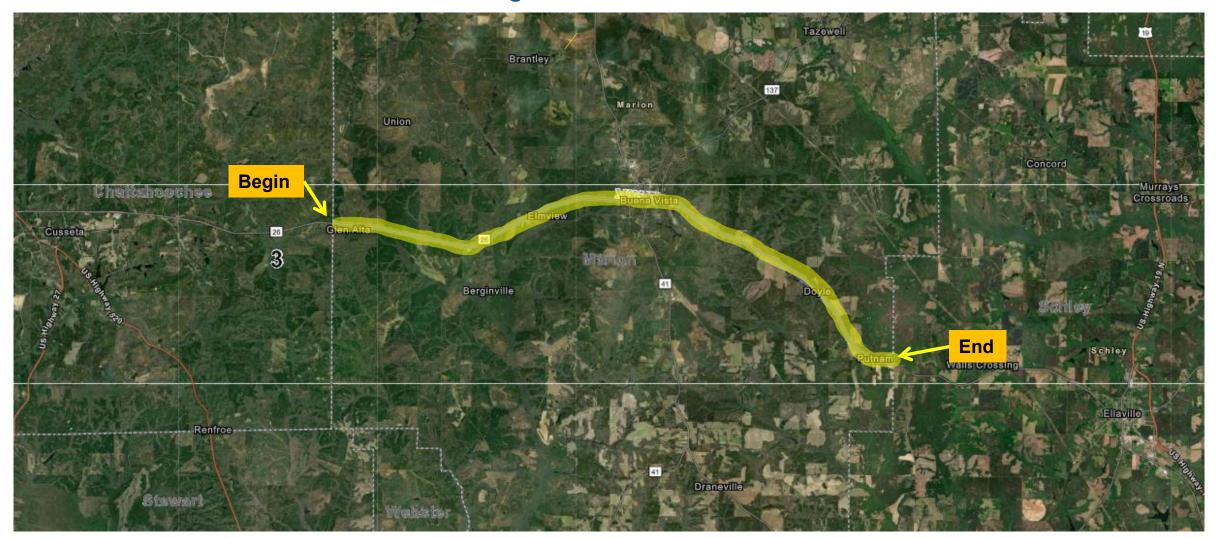
July 2025 Projects Throughout Georgia





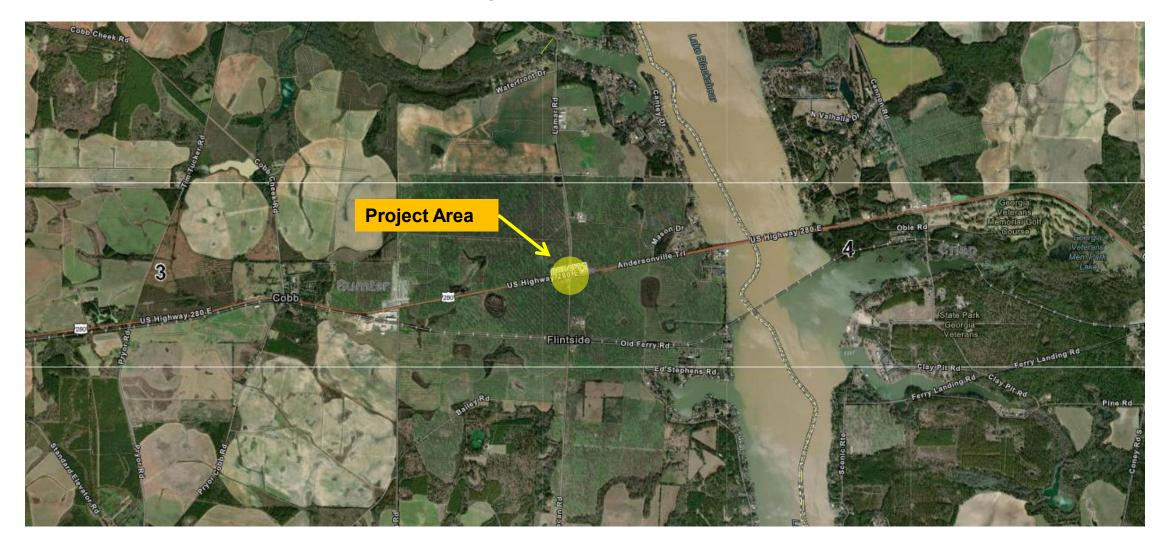
SR 26 FROM CHATTAHOOCHEE COUNTY LINE TO SCHLEY COUNTY LINE

Resurfacing Project in Marion County Congressional District 2



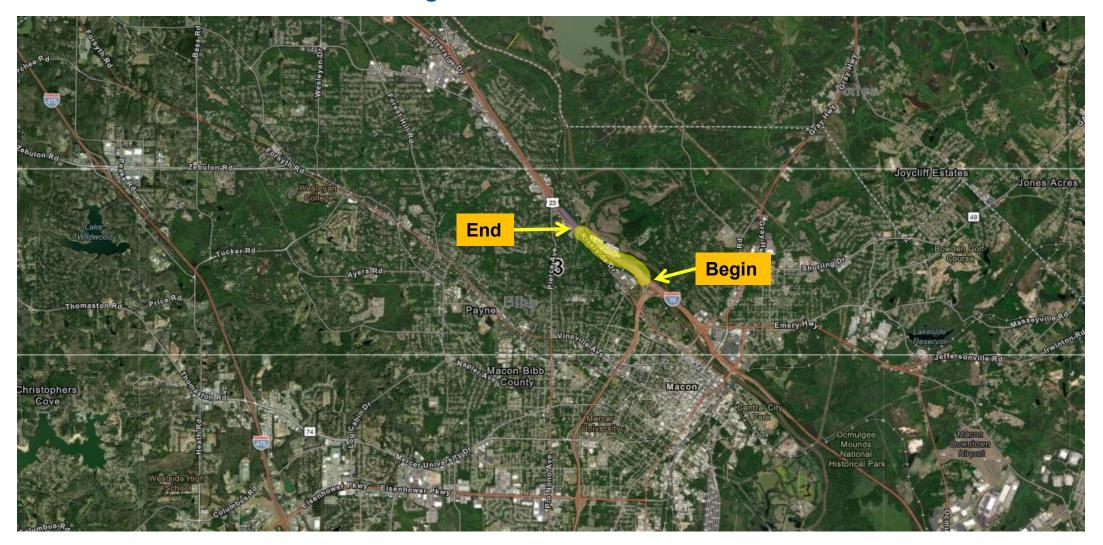


SR 30 @ LAMAR ROAD/PECAN ROAD Roundabout Project in Sumter County Congressional District 2



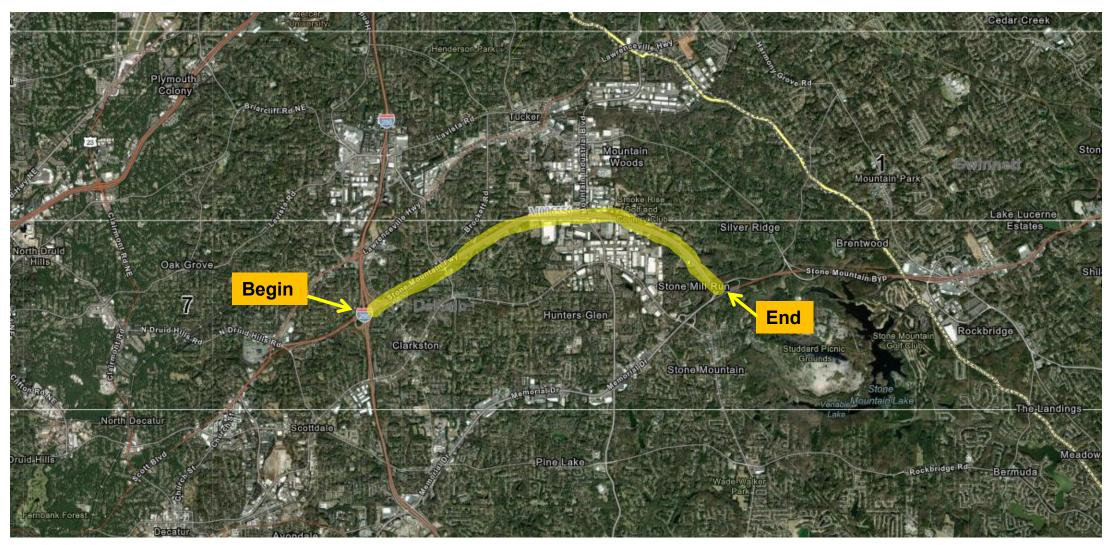


I-75 FROM I-16 TO CR 478/PIERCE AVE - PHASE VI Widening Project in Bibb County Congressional District 2 & 8



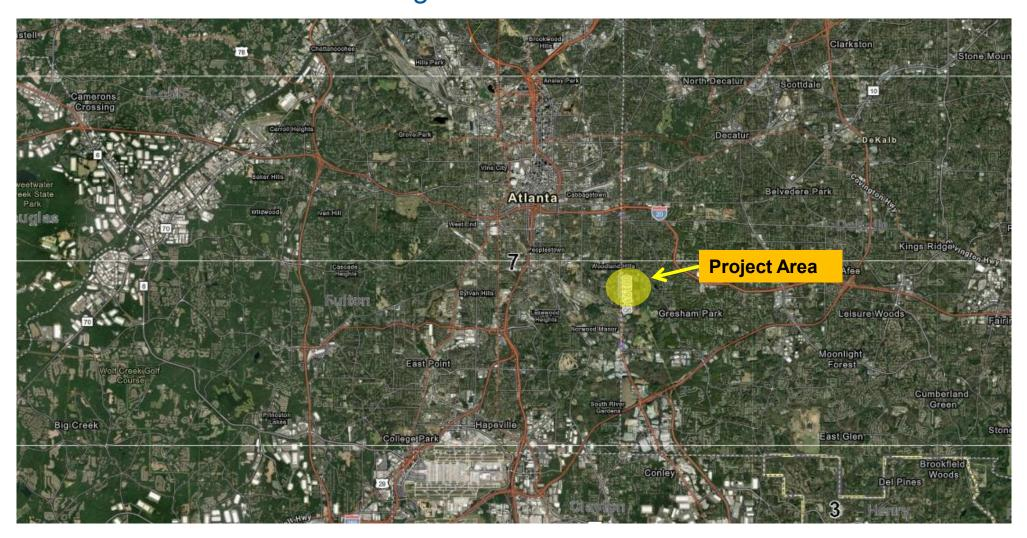


SR 410/US 78 FROM I-285 TO SR 10 Resurfacing Project in DeKalb County Congressional District 4 & 5





SR 3 & SR 42 @ 6 LOCS IN CLAYTON & FULTON – VRU Pedestrian Crossings Project in Fulton County Congressional District 5



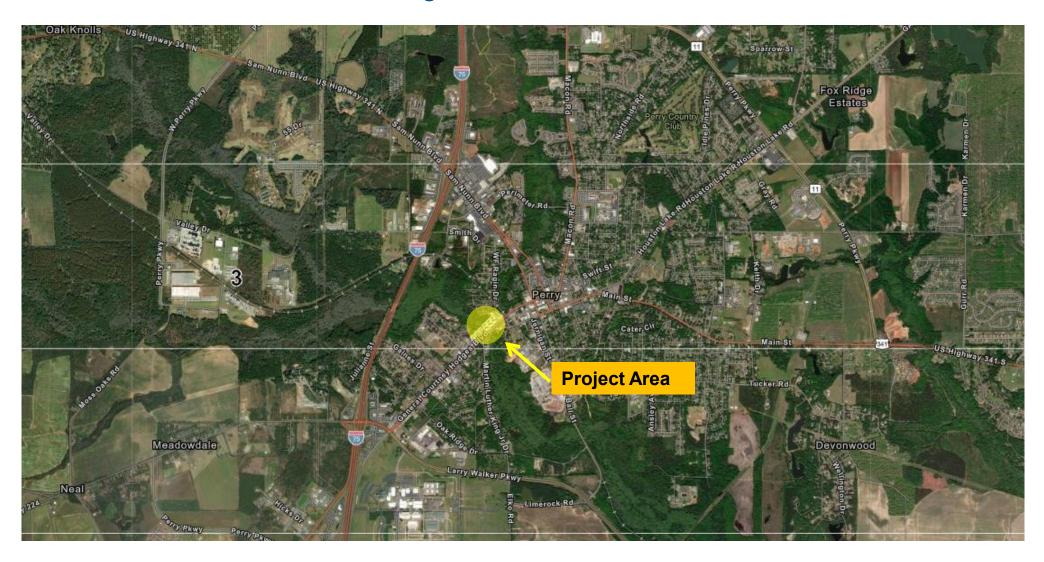


SR 29 FROM N OF SR 29BU TO SR 24 Resurfacing Project in Baldwin County Congressional District 8





SR 7/SR 127/US 41 @ BIG INDIAN CREEK IN PERRY Bridge Replacement Project in Houston County Congressional District 8



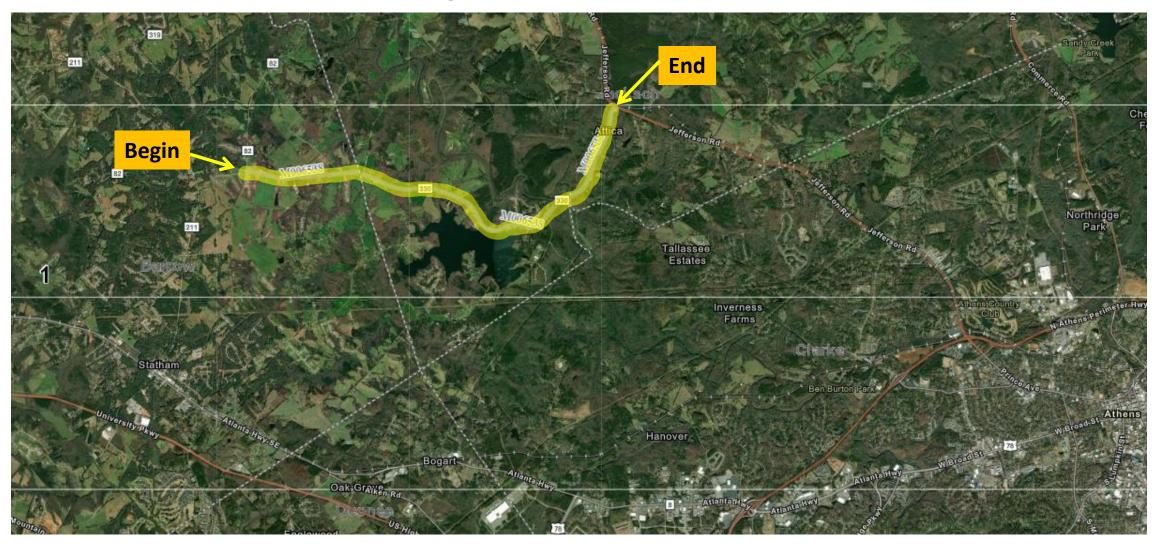


SR 7/SR 127/US 41 @ BIG INDIAN CREEK IN PERRY Bridge Replacement Project in Houston County Congressional District 8 (Continued)



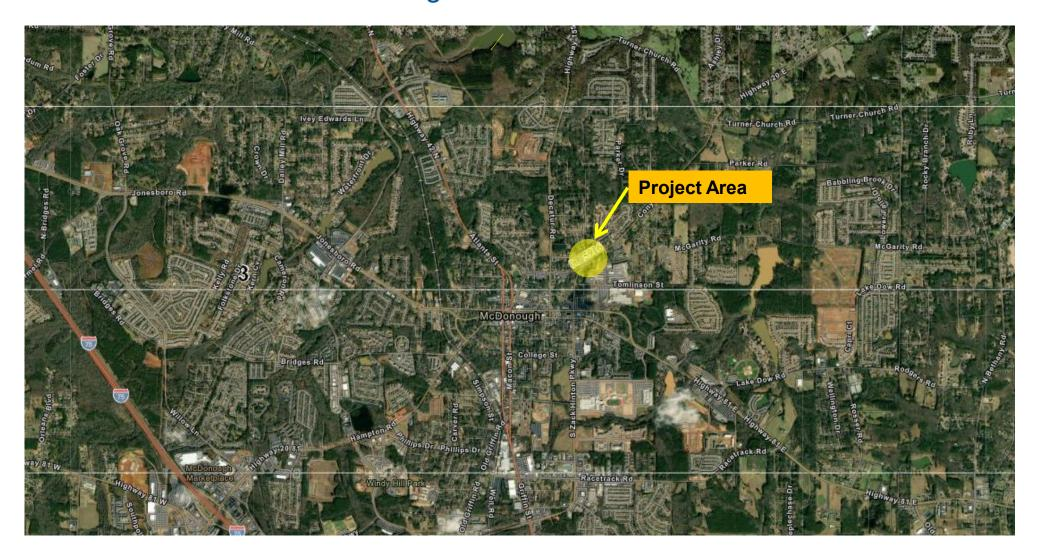


SR 330 FROM SR 82/BARROW TO SR 15 ALT/JACKSON Resurfacing Project in Jackson County Congressional District 9 & 10





SR 20 @ CS 992/MCGARITY ROAD & CS 608/LAWRENCEVILLE STREET Operational Improvement Project in Henry County Congressional District 10



Georgia Department of Transportation



July 2025 Letting

Proposed TIA Projects



Kenneth Franks State TIA Administrator June 18, 2025

24

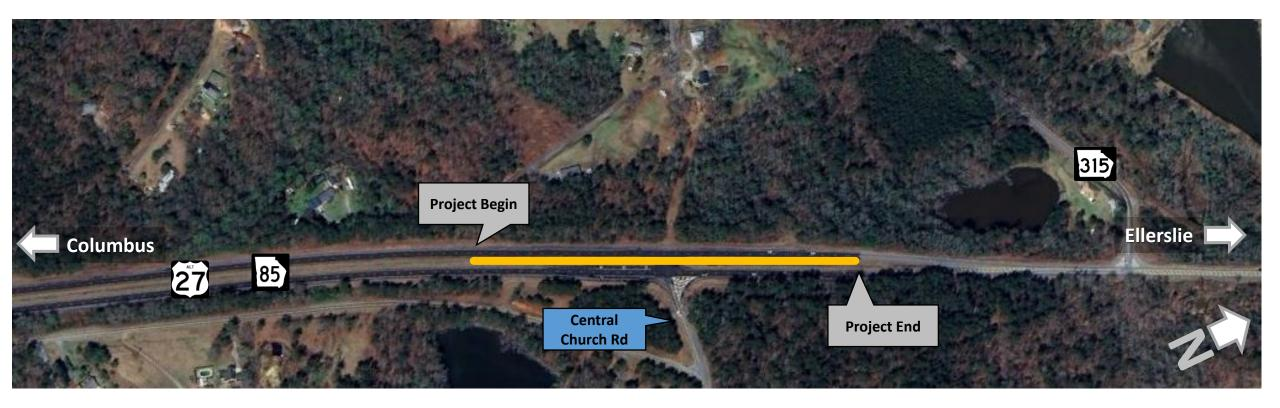


TIA Projects July 2025 Letting

| Project ID | Description | Primary County | Primary Work Type | Congressional District | Project Let By | TIA Region |
|------------|---|-------------------|-----------------------------|---------------------------|-------------------|------------------|
| 0019518 | SR 85 @ CR 187/CENTRAL CHURCH ROAD - TIA | Harris | Intersection Improvement | 003 | DOT | River Valley |
| 422390- | SR 89/US 441 FROM ORANGE STREET TO N OF SR 122 - TIA | Clinch | Widening | 008 | DOT | Southern Georgia |

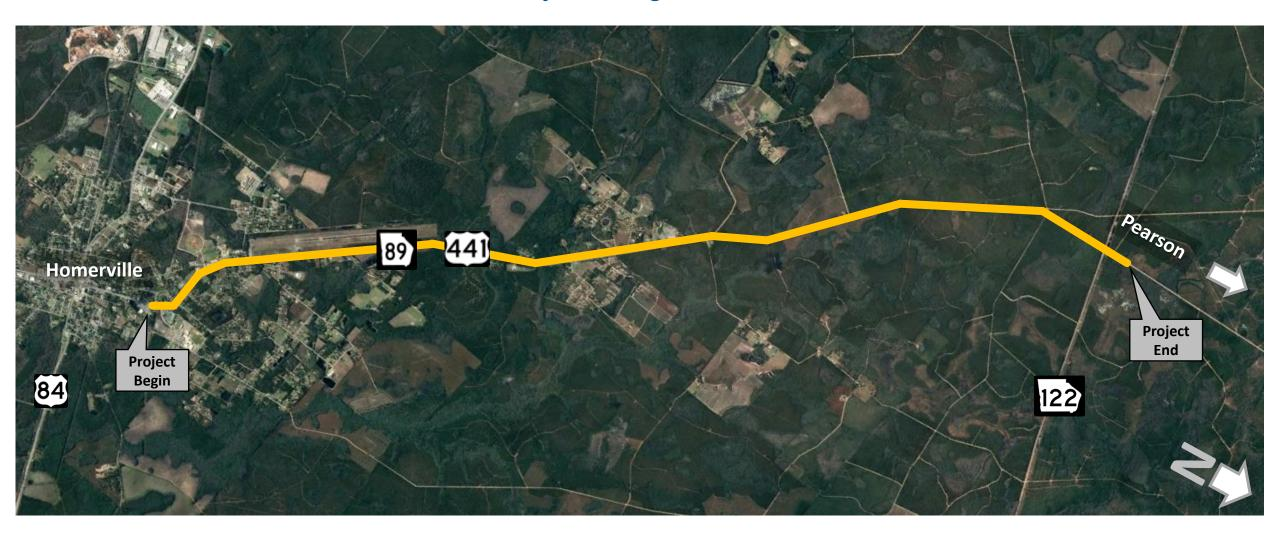


SR 85/US 27 Alt/Manchester Expy @ Central Church Rd Harris County – Congressional District 3

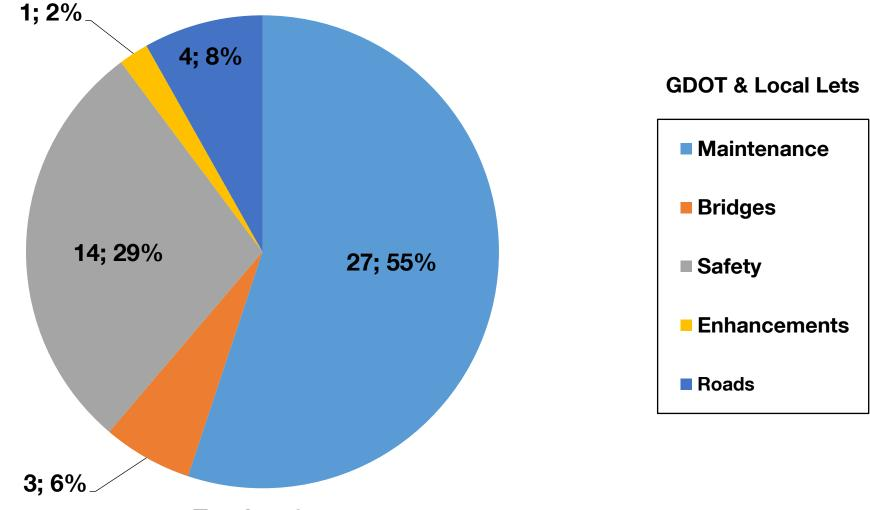




SR 89/US 441 from Orange St to N of SR 122 Clinch County – Congressional District 8





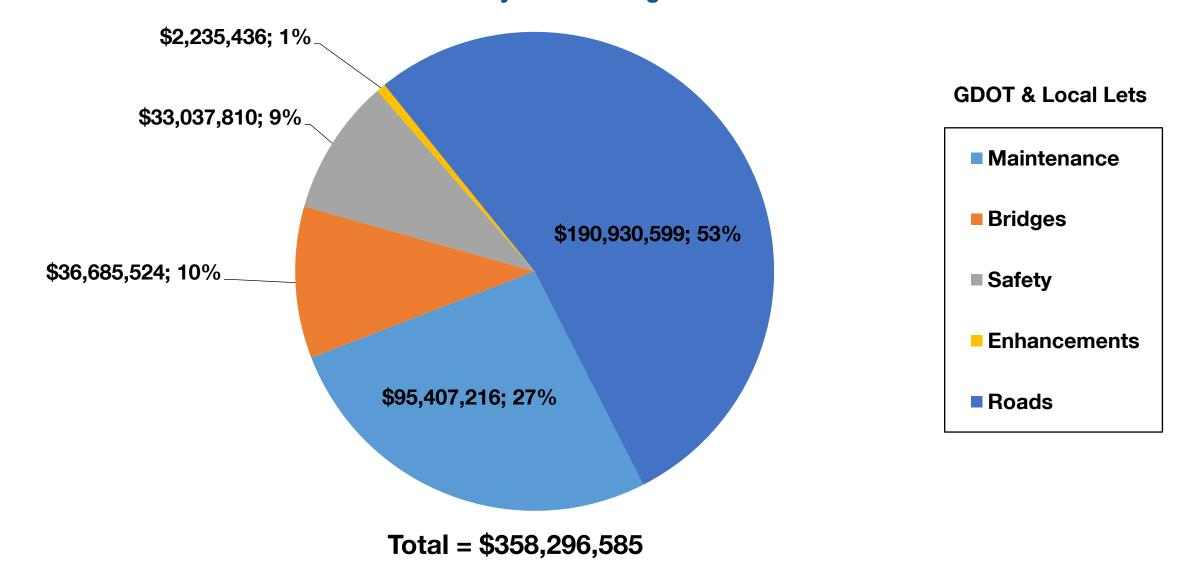


Total = 49

Georgia Department of Transportation



Fiscal Year 2025 Letting Report Dollar Amount of Projects July 2025 Letting





For Board Action Proposed Revisions to the Construction Work Program

Matt Markham Deputy Director of Planning June 18, 2025



June 2025 CWP Board Revision For Board Action

| Project ID | Description | County | Congressional District | Primary Work Type | Action |
|------------|---|---------|---------------------------|----------------------|----------------------------|
| 0019965 | I-285 FM N SHALLOWFORD RD TO HENDERSON RD-TOP END EXPRESS LN | DeKalb | 004 | Managed Lanes | Change in Description |
| 0017135 | I-285 FM NORTHSIDE DR TO N SHALLOWFORD RD-TOP END EXPRESS LN | Fulton | 004, 006, 007 | Managed Lanes | Change in Description |
| 0021252 | SR 11 FROM LAKEVIEW ROAD TO SR 247 CONN | Houston | 800 | Widening | Addition to the Program |





Commissioner's Report to the State Transportation Board


Russell R. McMurry, P.E. Commissioner June 18, 2025



Work Zone Crashes



Motorist's vehicle



GDOT Foreman's Vehicle Parked on Shoulder



Commissioner's Update: May 2025 Data

Transportation Fund Collections
 Employment Data
 Professional Services Procurement Update
 Highlights of Projects Open to Traffic



Bridge Replacement – 0015567 on SR 60 over Suches Creek in Union County







Bridge Replacement – 0015567 on SR 60 over Suches Creek in Union County





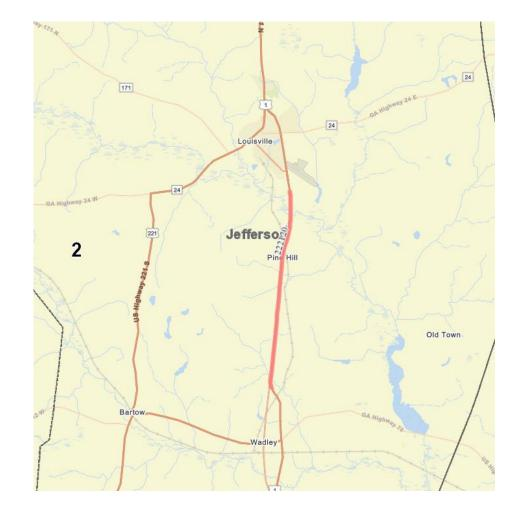
36



Widening and Reconstruction - 222120

US 1/SR 4 from the Wadley Bypass to the Louisville Bypass in Jefferson County







Widening and Reconstruction - 222120 US 1/SR 4 from the Wadley Bypass to the Louisville Bypass in Jefferson County





Bridge Replacement - 0018056 on Sand Valley Road over Duhart Creek in Jefferson County







Bridge Replacement - 0018056 on Sand Valley Road over Duhart Creek in Jefferson County





Bridge Rehabilitation - M006354 at various locations in Greene, Laurens, Newton and Richmond Counties







Bridge Rehabilitation - 006354 at various locations in Greene, Laurens, Newton and Richmond Counties





Construction of Terminal Building at Reidsville Municipal Airport in Tattnall County







Construction of Taxiway B and Compass Calibration Pad at Covington Municipal Airport in Newton County







Honors, Updates, Achievements & Recognitions



Personnel Announcements



Jason Willingham, P.E. District Engineer, GDOT District 4



Merishia Robinson Coleman Exec. Asst. to the Chief Engineer



TRB 7th International Conference on Roundabouts and Geometric Design







NATIONAL ACADEMIES TRANSPORTATION RESEARCH BOARD Conference on Roundabouts and Geometric Design June 8 - 12, 2025 • Atlanta, GA



TRB 7th International Conference on Roundabouts and Geometric Design











Foreman's Academy







GDOT Participates in Hurricane Preparedness Prep Rally



L to R: Director Glynn County EMA Jay Wiggins, EMA Coordinator Alec Eaton, GDOT DCO Jill Nagel and Asst. EMA Director Rachel Greene









GDOT Welcomes Summer Interns





Johnny Floyd I-75 Interchange Dedication





Georgia Department of Transportation

Board Committee Reports

- Statewide Transportation
 Planning/Strategic Planning Committee
- Intermodal Committee
- Committee of the Whole







Retirement Resolution

• Bradford "Brad" Saxon, P.E.







New BusinessAdjourn







State Transportation Board Meeting

June 18, 2025

56